INSTRUMENT NO. R8/98



PUBLIC ROADS ACT 1902 (NSW)

NOTIFICATION OF ROAD CLOSURES

Pursuant to section 20 of the Public Roads Act 1902 (NSW) I close the roads described in the schedule below

DATE. 19 February 1998

LINCOLNIAMES HAWKINS

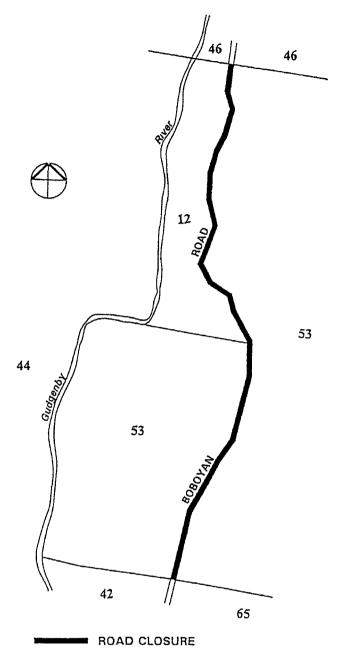
Delegate of the Minister

SCHEDULE

Plan No 1 Part of the old New South Wales road reserve now known as Boboyan Road within Blocks 12 and 53 in the District of Booth.

Plan No 2 · Part of the road known as Naas Road and former New South Wales road reserves within Blocks 57, 64 and 79 in the District of Booth.

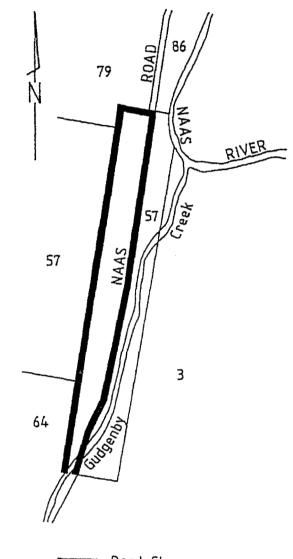
Plan No 3. Former New South Wales road reserves within Block 125 in the District of Paddys River.



DISTRICT OF BOOTH

This is Plan Number 1 annexed to Instrument No R8/98 signed on this day of february, 1998

NOTE The closure is for part of the old alignment of the Boboyan Road and is required so that the current and correct boundaries of the new alignment may be shown on survey plans

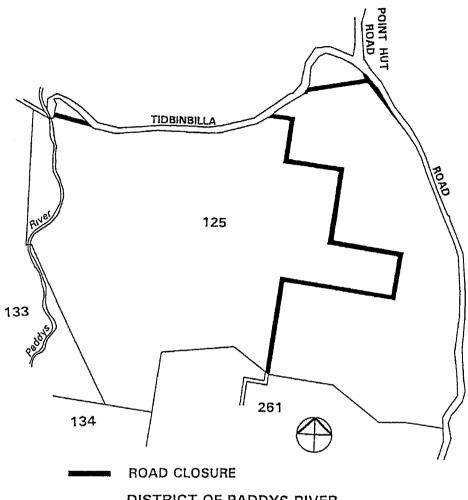


Road Closure
DISTRICT OF BOOTH

This is Plan Number Two annexed to Instrument No. R8/98 signed on this 19 day of February, 1998.

Delegate's Initials

NOTE. The closures are for roads that are not required under current leasing proposals.



DISTRICT OF PADDYS RIVER

This is Plan Number Three annexed to Instrument No 8/98 signed on this 19 day of February , 1998

NOTE. The closures are for roads that are not required under current leasing proposals.