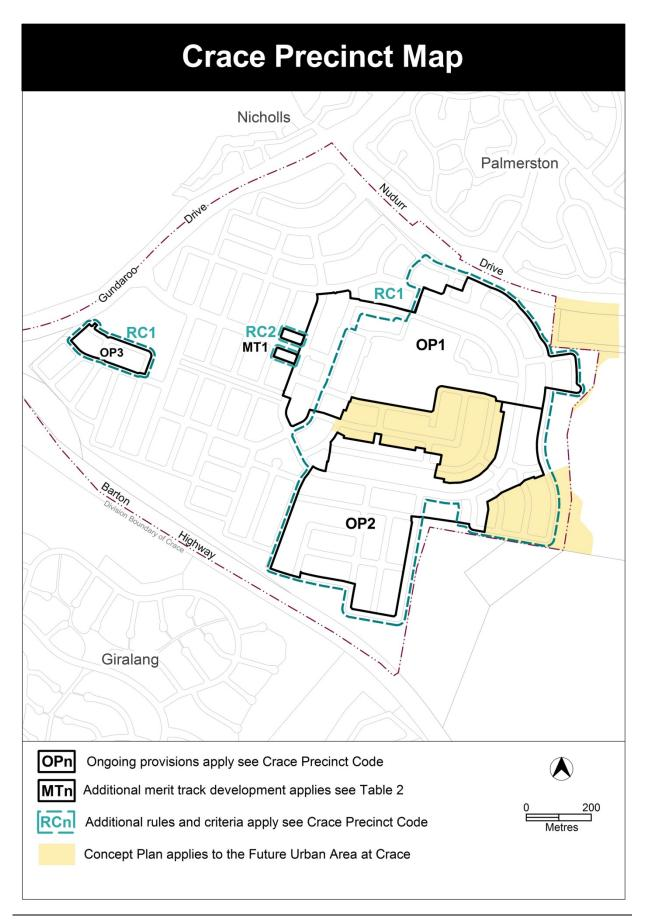


Crace Precinct Map and Code





Assessment Tracks

The following tables identify the additional prohibited development and additional merit track development for blocks and parcels shown in the Crace Precinct Map (identified as PDn or MTn). Development that is exempt from requiring development approval, other prohibited development and the minimum assessment track applicable to each development proposal is set out in the relevant zone development table.

The following table constitutes part of the relevant zone development table.

Table 2 – Additional merit track development

Additional merit track development that may be approved subject to assessment			
Suburb precinct map label	Zone	Development	
MT1	CZ5	craft workshop drink establishment indoor entertainment facility tourist resort	

NI2008-27

Crace Precinct Code

Contents

Introduction4			
Additiona	al rules and	criteria	6
RC1 – Re	sidential ar	ea	6
Eleme	nt 1: Site 1.1 1.2	Materials and landscaping	6
RC2 – Mix	xed Use Co	mmercial Development	12
Eleme	2.1 2.2	Ground floor use	12 12
Eleme	3.1	Number of storeys	
Other on	going provi	sions	14
OP1 – Cra	ace residen	tial area 1	14
OP2 – Cra	ace residen	itial area 2	15
OP3 – Cra	ace residen	tial area 3	16
P :	_		
Figure			
_		an 1	
Figure 2	Fencing pla	an 2	8
Figure 3	Fence loca	tion for corner blocks and blocks adjacent to open space	10
Figure 4	Fence loca	tion for north facing blocks	11
Figure 5	Crace resid	dential area 1	14
Figure 6	Crace resid	dential area 2	15

Figure 7 Crace residential area 3......16

Introduction

Name

The name of this code is **Crace Precinct Code**.

Application

The code applies to the Division of Crace.

Purpose

This code provides additional planning, design and environmental controls for specific areas or blocks and may also contain references to provisions in other codes.

In conjunction with other relevant codes it will be used by the *Authority* to assess development applications and offer guidance to intending applicants in designing development proposals and preparing development applications.

Structure

This code contains additional rules and/or criteria for particular blocks or parcels identified as areas RCn on the precinct map, to be read in conjunction with the relevant development code. It may also contain sub-parts.

Each element has one or more rules and, unless the respective rule is mandatory, each rule has an associated criterion. Rules provide quantitative, or definitive, controls. By contrast, criteria are chiefly qualitative in nature.

In some instances rules are mandatory. Such rules are accompanied by the words "This is a mandatory requirement. There is no applicable criterion." Non-compliance with a mandatory rule will result in the refusal of the development application. Conversely, the words "There is no applicable rule" is found where a criterion only is applicable.

Code hierarchy

Under the *Planning and Development Act 2007*, where more than one type of code applies to a development, the order of precedence if there is inconsistency of provisions between codes is: precinct code, development code and general code.

If more than one precinct code applies to the site, the most recent precinct code takes precedence to the extent of any inconsistency.

Definitions

Defined terms, references to legislation and other documents are italicised.

Definitions of terms used in this code are listed in part 13 of the Territory Plan or, for terms applicable only to this code, associated with the respective rule.

NI2008-27

Acronyms

ACTPLA Planning and Land Authority within the ACT Environment and

Sustainable Development Directorate

EPA ACT Environment Protection Authority

ESA ACT Emergency Services Agency

ESDD ACT Environment and Sustainable Development Directorate

NCA National Capital Authority

P&D Act Planning and Development Act 2007

TAMS ACT Territory and Municipal Services Directorate

Additional rules and criteria

This part applies to blocks and parcels identified in the Crace Precinct Map (RCn). It should be read in conjunction with the relevant zone development code and related codes.

RC1 - Residential area

This part applies to blocks and parcels identified in area RC1 shown on the Crace Precinct Map.

Element 1: Site

Rules	Criteria	
1.1 Materials and landscaping		
R1 This rule applies to shaded blocks on figure 1 and figure 2. Fence forward of the building line complies with all of the following a) is constructed of masonry or stone work and includes infill panels of one or more of the following: i) timber slats (excluding raw treated pine or palings) ii) metal slats (except metal cladding or swimming pool fencing) b) the minimum area of planting to the solid masonry wall is 50%	C1 Fence achieves all of the following: a) partial transparency b) quality materials c) complements materials used in the dwelling d) landscape treatment to reduce visual impact	



Figure 1 Fencing plan 1

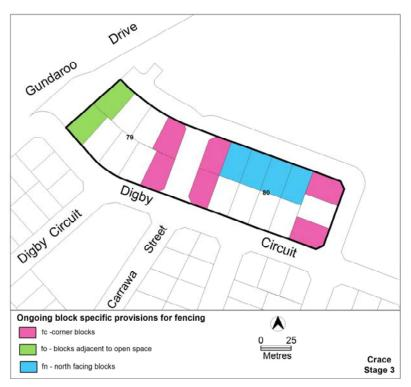


Figure 2 Fencing plan 2

Rul	es		Criteria
1.2	Βοι	ındary fence	
R2			
	This rule applies to corner blocks shown on figures 1 and 2.		This is a mandatory requirement. There is no applicable criterion.
	Fence forward of the <i>building line</i> complies with all of the following:		
a)	a) for up to 9m from the corner of the primary and secondary frontages		
	i)	the maximum height of fence is 900mm	
	ii)	the minimum height of fence is 600mm	
	iii)	is located on the block boundary	
b)	•	greater than 9m from the corner of the nary and secondary frontages	
	i) ii)	the maximum height of fence is 1.5m on or adjacent to the block's secondary frontage (except for north facing blocks)	
	iii)	for no less than 50%, the fence is setback 600mm from the boundary	
Note	: this	rule is illustrated in figure 3.	

Rules			Criteria
R3			
This rule applies to blocks adjacent to open		applies to blocks adjacent to open	This is a mandatory requirement. There is no
spa	ce sh	own on figures 1 and 2.	applicable criterion.
Fence forward of the <i>building line</i> complies with all of the following:			
a)		up to 9m from the corner of the primary secondary frontages	
	i)	the maximum height of fence is 1m	
	ii)	is located on the block boundary	
b)		greater than 9m from the corner of the nary and secondary frontages	
	i)	the maximum height of fence is 1.5m	
	ii)	on or adjacent to the secondary frontage	
	iii)	for no less than 50%, the fence is setback 600mm from the boundary	
Note: this rule is illustrated in figure 3.			
R4			
This rule applies to north facing blocks shown on figures 1 and 2.		• • • • • • • • • • • • • • • • • • • •	This is a mandatory requirement. There is no applicable criterion.
Fence forward of the <i>building line</i> complies with all of the following:			
a) the maximum height of fence is 1.5m		maximum height of fence is 1.5m	
b) is adjacent to the principal <i>private open</i> space			
c) for no less than 50%, the fence is setback		·	
600mm from the boundary			
Note	e: this	rule is illustrated in figure 4.	

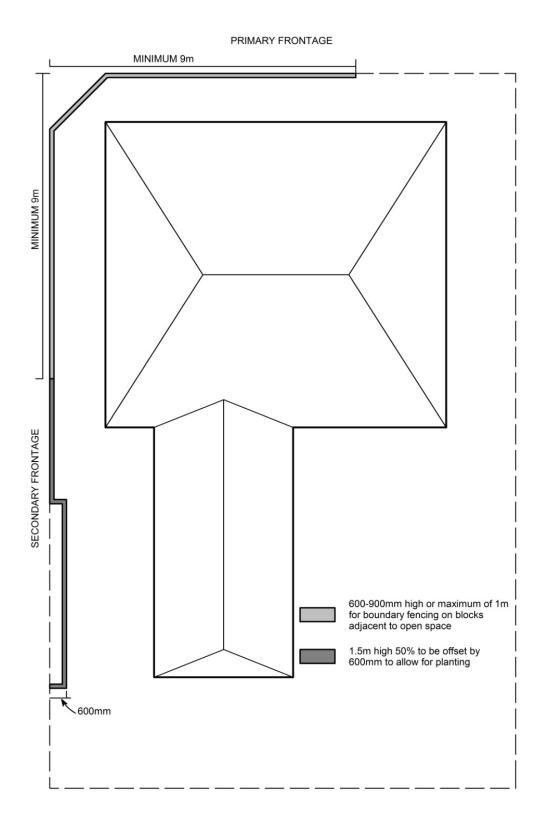


Figure 3 Fence location for corner blocks and blocks adjacent to open space

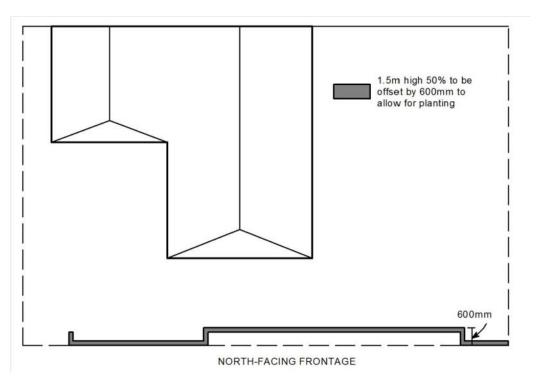


Figure 4 Fence location for north facing blocks

RC2 – Mixed Use Commercial Development

This part applies to blocks and parcels identified in area RC2 shown on the Crace Precinct Map.

Element 2: Use

Rules	Criteria	
2.1 Ground floor use		
R5 One or more of the following uses are not permitted above the ground floor: a) COMMUNITY USE b) craft workshop c) indoor entertainment facility d) indoor recreation facility e) NON RETAIL COMMERCIAL USE f) restaurant g) SHOP	Noise generating uses are located to minimise impacts on residential or commercial accommodation.	
2.2 Ground floor use – floor area limit		
Where development includes one or more of the following: a) COMMUNITY USE b) craft workshop c) indoor entertainment facility d) indoor recreation facility e) NON RETAIL COMMERCIAL USE f) Restaurant g) SHOP the maximum gross floor area per establishmen or tenancy is 200 m²	commercial activities included with multi unit housing development achieves all of the following: a) ancillary to <i>RESIDENTIAL USE</i> b) services the local residents only	

Element 3: Buildings

Rules	Criteria
3.1 Number of storeys	
R7	C7
The maximum number of storeys is 3.	Buildings achieve all of the following:
	a) compatibility with the desired character
	b) reasonable solar access to dwellings on
	adjoining residential blocks and their
	associated private open space
	The maximum number of storeys is 4.

Other ongoing provisions

This part applies to blocks and parcels identified as ongoing provisions (OPn) in the Crace Precinct Map. It should be read in conjunction with the relevant zone development code and related codes.

OP1 – Crace residential area 1

This part applies to blocks and parcels identified in area OP1 shown on the Crace Precinct Map.

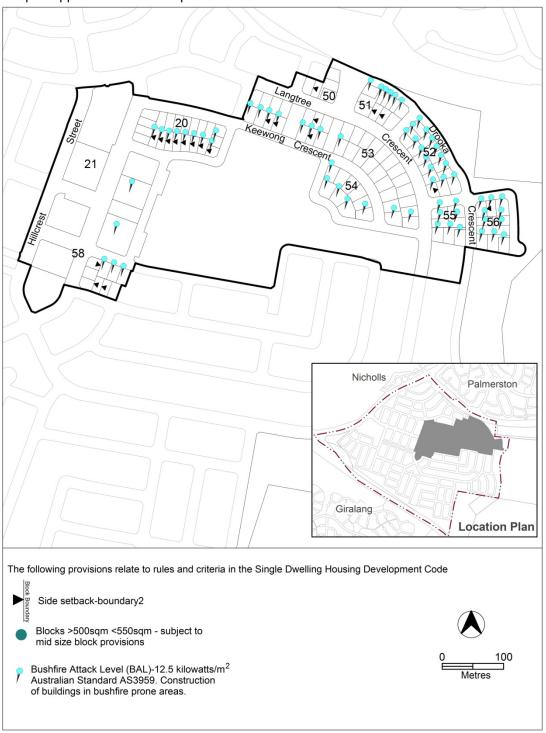


Figure 5 Crace residential area 1

OP2 – Crace residential area 2

This part applies to blocks and parcels identified in area OP2 shown on the Crace Precinct Map.



Figure 6 Crace residential area 2

OP3 – Crace residential area 3

This part applies to blocks and parcels identified in area OP3 shown on the Crace Precinct Map.

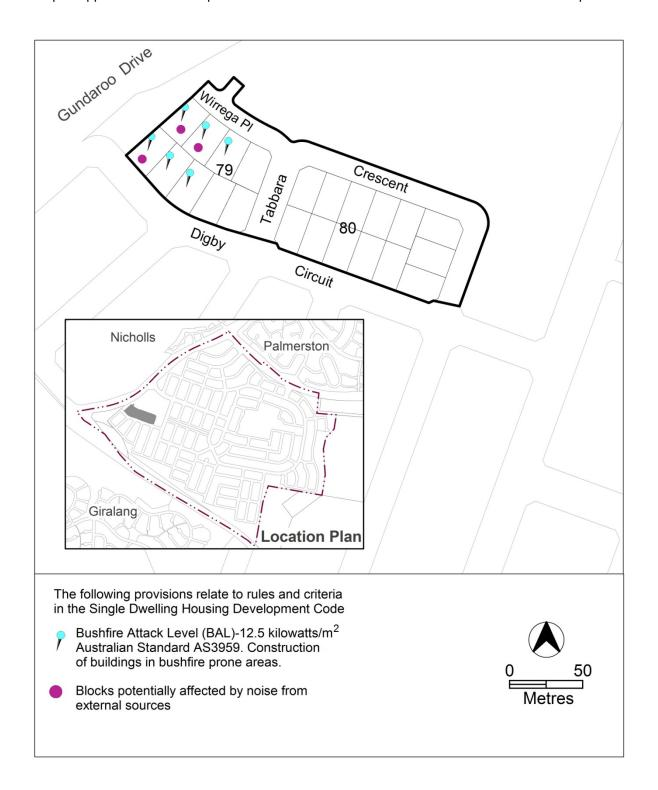


Figure 7 Crace residential area 3