

# Coombs and Wright Concept Plan

#### Amendment History:

Version No. 1 - Commenced on 19 December 2008 following a variation to the *Territory Plan*. Version No. 2 - Commenced on 22 January 2010 following a technical amendment to the *Territory Plan*.

# Contents

| Introduction                  |  | 1 |
|-------------------------------|--|---|
| Part A – Land use             |  |   |
|                               | Land use plan                                  |   |
| Element 2:                    | Precincts                                      |   |
| Element 3:                    | Identification of key roads                    |   |
| Part B – Subdivision          |  |   |
| Element 4:                    | Block sizes                                    |   |
| Element 5:                    | Multi-unit housing                             |   |
| Element 6:                    | Open space                                     |   |
| Element 7:                    | Shared paths                                   |   |
| Element 8:                    | Road network                                   |   |
| Element 9:                    | Stormwater                                     |   |
| Part C – Buildings and struct | ures   |   |
| Element 10:                   |  |   |
| Element 11:                   | Residential buildings – RZ5                    |   |
| Element 12:                   | Local centre/mixed use node – CZ5/CZ4          |   |
| Element 13:                   |  |   |
| Element 14:                   | Access to and from Uriarra Road                |   |
| Element 15:                   | Multi-unit sites                               |   |
| Element 16:                   | Building envelopes – all zones                 |   |
| Part D – Environment          |  |   |
|                               | Matters of national environmental significance |   |

## Introduction

**Coombs and Wright** are located in the south-western corner of Molonglo. **Coombs** is located on the eastern side of the north-south arterial road, between the road and Molonglo River. **Wright** is located on the western side of the north-south arterial, between the road and Stromlo Forest Park and north of Cotter Road. The majority of the suburbs are proposed to be developed for residential uses with connections to surrounding suburbs and key features such as Stromlo Forest Park and Molonglo River corridor.

#### Application

This plan applies to land at Coombs and Wright in Molonglo Valley, as shown on figure 1.

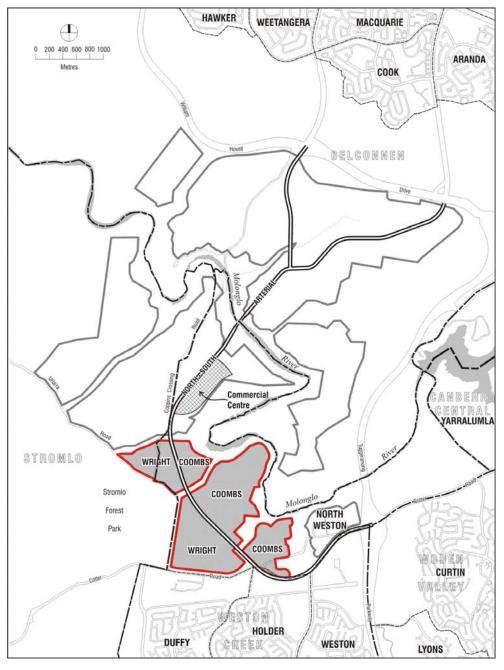


Figure 1: Location of Coombs and Wright in Molonglo Valley

**Parts A and B** of this plan apply only to the future urban area (FUA) in **Coombs and Wright**. The FUA will diminish in size as estate development plans are approved, and final land use zones established under part 5.5 of the *Planning and Development Act 2007*.

Part C of this plan applies to the whole of Coombs and Wright, as defined by figure 1.

Part D of this code applies to the area defined by figure 6.

This plan contains **rules**, which provide the quantitative or definitive controls for development, and **criteria**, which provide qualitative controls for development. In some instances rules are mandatory. Mandatory rules are marked by the words "This is a mandatory requirement. There is no applicable criterion", in the adjacent criteria column. Non-compliance with a mandatory rule will result in the refusal of a development application. In other instances the words "There is no applicable rule" are used. In this case the proposal is assessed against the relevant criterion. Where both rule and criterion apply, compliance with the rule is deemed to satisfy the particular requirement. Provided the relevant criterion can be met, strict compliance with the rule is not required.

# Purpose

The purpose of this plan is to:

- a. guide the design and assessment of estate development plans (subdivision proposals) in **Coombs and Wright**
- b. inform the allocation of final zones at the time when a parcel of land ceases to be part of the future urban area following subdivision
- c. guide the development of individual blocks in concert with other relevant codes under the *Territory Plan*
- d. guide the development and management of the public realm.

This plan is based on the principles and policies set out in the *Structure Plan - Molonglo and North Weston* of the *Territory Plan*.

# **Desired planning outcomes**

The intent of the development controls (i.e. rules and criteria) is to:

- (a) provide diverse housing types, block sizes, densities and affordability to meet the changing needs of households and to encourage the formation of a diverse community
- (b) allow for zoning to accommodate higher residential densities and building heights, community facilities and mixed use retail/commercial activity centres supported by residential development close to areas of higher amenity and the north-south arterial road which includes a major public transport route
- (c) provide safe, compact, walkable residential precincts with convenient vehicular, pedestrian, cycle and public transport access to recreational, retail/commercial and community facilities
- (d) provide a legible and permeable road network that integrates safe and adequate pedestrian and cycle access to the precinct and connectivity to surrounding suburbs, facilities and features such as Stromlo Forest Park, Molonglo River corridor and Duffy Primary School and the urban open space network
- (e) adhere generally to the principles of a child friendly city promoted by UNICEF
- (f) encourage walking, cycling and the use of public transport
- (g) incorporate principles of contemporary best practice for energy efficiency, water conservation, solar access and ecological sustainability
- (h) retain the landscape setting and significant natural elements of the site as part of an urban open space network that responds to the topography of the area, contributes to 'place-making' character,

and where possible connects to adjacent suburbs with high levels of public access, amenity and safety

- (i) minimise the impact of the arterial road traffic noise on residential development
- (j) provide for effective buffers between development and potential areas of Pink-tailed worm lizard habitat with a moderate or high quality habitat ranking
- (k) ensure protection of areas or items of heritage significance
- (I) maximise features of the area including views of Black Mountain and the Brindabella Range, and access to Molonglo River and the proposed Weston Creek pond
- (m) reduce bushfire risk and provide appropriate bushfire protection
- (n) provide for a street and pedestrian movement network with a legible hierarchy and function that integrates safe and adequate pedestrian and cycle access and connectivity
- (o) make provision for community facilities and retail/commercial uses with a high level of access and amenity
- (p) employ stormwater management measures and encourage efficient use of water through water sensitive urban design measures
- (q) encourage the efficient use of energy through block energy ratings, the integration of public transport, and a neighbourhood layout that promotes walking and cycling.

#### **Code hierarchy**

This concept plan is deemed to be a **precinct code** under the *Planning and Development Act 2007*. More than one type of code may apply to a particular development proposal. Occasionally inconsistencies between the provisions arise, particularly where a precinct code seeks to apply special provisions in response to particular local circumstances or planning issues. Where this occurs, a **precinct code** prevails over a **development code** and a **general code**, but only to the extent of the inconsistency.

#### Glossary

Zones referred to in this plan:

- **CFZ** community facility zone
- CZ4 commercial local centre zone
- CZ5 commercial mixed use zone
- CZ6 leisure and accommodation zone
- NUZ4 river corridor zone
- PRZ1 urban open space zone.
- RZ1 residential suburban zone
- RZ4 medium density residential zone
- RZ5 high density residential zone

# **Definitions of terms**

In this plan:

Block means a parcel of land, whether or not the subject of a lease.

**Desired character** means the form of development in terms of siting, building bulk and scale, and the nature of the resulting *streetscape* that is consistent with the relevant zone objectives.

**Dwelling** means a building or part of a building used as a self contained residence which must include:

- food preparation facilities;
- a bath or shower; and

NI2008-27

• a closet pan and wash basin.

It includes *outbuildings* and works normal to a dwelling.

**Net residential density** is the ratio of the number of dwellings to the area of land they occupy including internal public streets plus half the width of adjoining roads that provide vehicular access to dwellings.

(AMCORD, PNP 6, p.2)

**Northern boundary** means a boundary of a *block* where a line drawn perpendicular to the boundary is oriented between  $45^{\circ}$  west of north and  $45^{\circ}$  east of north.

**Private open space** means an outdoor area within a *block* useable for outdoor living activities, and may include balconies, terraces or decks but does not include any area required to be provided for the parking of motor vehicles and any common driveways and common vehicle manoeuvring areas.

Single dwelling housing means the use of land for residential purposes for a single dwelling only.

Single dwelling block means a *block* with one of the following characteristics

- a) originally leased or used for the purpose of *single dwelling housing*
- b) created by a consolidation of *block*s, at least one of which was originally leased or used for the purpose of *single dwelling housing*

| Part A – Land use  |  |  |  |
|--|--|--|--|
| Notes:   |  |  |  |
| 1. Precincts referred to in this part are shown  | on figure 2, subject to element 2.   |  |  |
| 2. Roads referred to in this part are shown on   | figure 3, subject to element 3.  |  |  |
| <ol> <li>Signalised intersections on the north-south<br/>element 3.</li> </ol>   | arterial road are shown on figure 3, subject to  |  |  |
| <ol> <li>Sections referred to in this part are shown sections lines.</li> </ol>  | on figure 4, and they are located by cross   |  |  |
| Element 1: Land use plan   |  |  |  |
| Rules  | Criteria   |  |  |
| Note: Desired planning outcomes relevant to this element are: (a), (b), (c), (e), (f), (g), (h), (j), (k), (o), (p) and (q). |  |  |  |
| R1   | C1   |  |  |
| The land use plan submitted with an estate   | Precinct A   |  |  |
| development plan (EDP) is in accordance with figure 4.   | Subject to the identification of precincts and key roads in accordance with elements 2 and 3, and to the zoning of land that is not in a future urban area, the land use plan submitted with an EDP shows in precinct A,             |  |  |
|  | <ul> <li>a) RZ1, consistent with desired planning<br/>outcome (a)</li> </ul>   |  |  |
|  | b) PRZ1, consistent with desired planning outcome (h).   |  |  |
| R2   | C2   |  |  |
| The land use plan submitted with an EDP is in  | Precinct B   |  |  |
| accordance with figure 4.  | Subject to the identification of precincts and key<br>roads in accordance with elements 2 and 3,<br>and to the zoning of land that is not in a future<br>urban area, the land use plan submitted with an<br>EDP shows in precinct B, |  |  |
|  | a) RZ5, not less than 6.5ha, consistent with desired planning outcome (b)  |  |  |
|  | b) RZ4, not less than 2ha, consistent with desired planning outcome (b)  |  |  |
|  | <ul> <li>c) PRZ1, following the watercourse,<br/>consistent with desired planning outcome<br/>(h).</li> </ul>  |  |  |
|  | <ul> <li>d) RZ1, consistent with desired planning<br/>outcome (a) over the balance.</li> </ul>   |  |  |

| R3  | C3   |  |
|---|--|--|
| The land use plan submitted with an EDP is in | Precinct C   |  |
| accordance with figure 4.                     | Subject to the identification of precincts and key<br>roads in accordance with elements 2 and 3,<br>and to the zoning of land that is not in a future<br>urban area, the land use plan submitted with an<br>EDP shows in precinct C, CZ5, not less than<br>0.4ha, consistent with desired planning<br>outcome (b). |  |
| R4  | C4   |  |
| The land use plan submitted with an EDP is in | Precinct D   |  |
| accordance with figure 4.                     | Subject to the identification of precincts and key<br>roads in accordance with elements 2 and 3,<br>and to the zoning of land that is not in a future<br>urban area, the land use plan submitted with an<br>EDP shows in precinct D, consistent with<br>desired planning outcome (b),                              |  |
|   | <ul> <li>a) CZ5 on the south eastern side of road 3,<br/>not less than 1.4ha</li> </ul>  |  |
|   | b) CZ4, not less than 0.9ha.   |  |
| R5  | C5   |  |
| The land use plan submitted with an EDP is in | Precinct E   |  |
| accordance with figure 4.                     | Subject to the identification of precincts and key<br>roads in accordance with elements 2 and 3,<br>and to the zoning of land that is not in a future<br>urban area, the land use plan submitted with an<br>EDP shows in precinct E, RZ5, not less than<br>1ha, consistent with desired planning outcome<br>(b).   |  |
| R6  | C6   |  |
| The land use plan submitted with an EDP is in | Precinct F   |  |
| accordance with figure 4.                     | Subject to the identification of precincts and key<br>roads in accordance with elements 2 and 3,<br>and to the zoning of land that is not in a future<br>urban area, the land use plan submitted with an<br>EDP shows in precinct F a minimum overall<br>area of 17ha comprising,                                  |  |
|   | <ul> <li>a) CFZ, not less than 6ha, to accommodate,<br/>at a minimum, an educational<br/>establishment (primary school), community<br/>activity centre and child care centre,<br/>consistent with desired planning outcome<br/>(b)</li> </ul>  |  |

|   | <ul> <li>b) PRZ1, not less than 0.3ha at the junction of<br/>roads 3, 7 and 8 consistent with desired<br/>planning outcome (h)</li> </ul>  |  |  |
|---|--|--|--|
|   | <ul> <li>PRZ1 and NUZ4, in the balance to<br/>accommodate Coombs urban open space<br/>corridor specified in R23) and C23).</li> </ul>  |  |  |
| R7  | C7   |  |  |
| The land use plan submitted with an EDP is in | Precinct G   |  |  |
| accordance with figure 4.                     | Subject to the identification of precincts and key roads in accordance with elements 2 and 3, and to the zoning of land that is not in a future urban area, the land use plan submitted with an EDP shows in precinct G,   |  |  |
|   | <ul> <li>a) RZ5, not less than 2.7ha, consistent with<br/>desired planning outcome (b)</li> </ul>  |  |  |
|   | <ul> <li>b) PRZ1, following the watercourse,<br/>consistent with desired planning outcome<br/>(h).</li> </ul>  |  |  |
| R8  | C8   |  |  |
| The land use plan submitted with an EDP is in | Precinct H   |  |  |
| accordance with figure 4.                     | Subject to the identification of precincts and key<br>roads in accordance with elements 2 and 3,<br>and to the zoning of land that is not in a future<br>urban area, the land use plan submitted with an<br>EDP shows in precinct H, RZ1, consistent with<br>desired planning outcome (a).                         |  |  |
| R9  | C9   |  |  |
| The land use plan submitted with an EDP is in | Precinct I   |  |  |
| accordance with figure 4.                     | Subject to the identification of precincts and key<br>roads in accordance with elements 2 and 3,<br>and to the zoning of land that is not in a future<br>urban area, the land use plan submitted with an<br>EDP shows in precinct I, RZ5, not less than<br>5.9ha, consistent with desired planning<br>outcome (b). |  |  |
| R10   | C10  |  |  |
| The land use plan submitted with an EDP is in | Precinct J   |  |  |
| accordance with figure 4.                     | Subject to the identification of precincts and key<br>roads in accordance with elements 2 and 3,<br>and to the zoning of land that is not in a future<br>urban area, the land use plan submitted with an<br>EDP shows in precinct J, CZ5, not less than<br>2ha, consistent with desired planning outcome<br>(b).   |  |  |

| R11   | C11  |  |
|---|--|--|
| The land use plan submitted with an EDP is in | Precinct K   |  |
| accordance with figure 4.                     | Subject to the identification of precincts and key roads in accordance with elements 2 and 3, and to the zoning of land that is not in a future urban area, the land use plan submitted with an EDP shows in precinct K, CZ5, not less than 1.7ha, consistent with desired planning outcome (b). |  |
| R12   | C12  |  |
| The land use plan submitted with an EDP is in | Precinct L   |  |
| accordance with figure 4.                     | Subject to the identification of precincts and key roads in accordance with elements 2 and 3, and to the zoning of land that is not in a future urban area, the land use plan submitted with an EDP shows in precinct L, RZ1, consistent with desired planning outcome (a).                      |  |
| R13   | C13  |  |
| The land use plan submitted with an EDP is in | Precinct M   |  |
| accordance with figure 4.                     | Subject to the identification of precincts and key<br>roads in accordance with elements 2 and 3,<br>and to the zoning of land that is not in a future<br>urban area, the land use plan submitted with an<br>EDP shows in precinct M,   |  |
|   | a) RZ5, not less than 4.2ha, consistent with desired planning outcome (b)  |  |
|   | <ul> <li>b) PRZ1 and NUZ4, following the<br/>watercourse, consistent with desired<br/>planning outcome (h).</li> </ul>   |  |
| R14   | C14  |  |
| The land use plan submitted with an EDP is in | Precinct N   |  |
| accordance with figure 4.                     | Subject to the identification of precincts and key roads in accordance with elements 2 and 3, and to the zoning of land that is not in a future urban area, the land use plan submitted with an EDP shows in precinct N,   |  |
|   | a) RZ5, not less than 5ha, consistent with desired planning outcome (b)  |  |
|   | <ul> <li>b) PRZ1, following the watercourse, not less<br/>than 60 metres at widest point, consistent<br/>with desired planning outcome (h).</li> </ul>   |  |

| R15   | C15   |  |
|---|---|--|
| The land use plan submitted with an EDP is in | Precinct O  |  |
| accordance with figure 4.                     | Subject to the identification of precincts and key<br>roads in accordance with elements 2 and 3,<br>and to the zoning of land that is not in a future<br>urban area, the land use plan submitted with an<br>EDP shows in precinct O, CZ5, not less than<br>1.7ha, consistent with desired planning<br>outcome (b).  |  |
| R16   | C16   |  |
| The land use plan submitted with an EDP is in | Precinct P  |  |
| accordance with figure 4.                     | Subject to the identification of precincts and key<br>roads in accordance with elements 2 and 3,<br>and to the zoning of land that is not in a future<br>urban area, the land use plan submitted with an<br>EDP shows in precinct P, RZ5, not less than<br>1.75ha, consistent with desired planning<br>outcome (b). |  |
| R17   | C17   |  |
| The land use plan submitted with an EDP is in | Precinct Q  |  |
| accordance with figure 4.                     | Subject to the identification of precincts and key roads in accordance with elements 2 and 3, and to the zoning of land that is not in a future urban area, the land use plan submitted with an EDP shows in precinct Q,  |  |
|   | <ul> <li>a) RZ5, not less than 2.1ha, consistent with<br/>desired planning outcome (b)</li> </ul>   |  |
|   | <ul> <li>b) PRZ1, following the watercourse, not less<br/>than 75 metres wide, consistent with<br/>desired planning outcome (h).</li> </ul>   |  |
| R18   | C18   |  |
| The land use plan submitted with an EDP is in | Precinct R  |  |
| accordance with figure 4.                     | Subject to the identification of precincts and key roads in accordance with elements 2 and 3, and to the zoning of land that is not in a future urban area, the land use plan submitted with an EDP shows in precinct R,  |  |
|   | a) predominantly RZ1, consistent with desired planning outcome (a)  |  |
|   | <ul> <li>b) CFZ, not less than 0.85ha, located<br/>adjacent to CZ5 in precinct O, with frontage<br/>to a collector road</li> </ul>  |  |
|   | c) PRZ1, not less than 1ha, located adjacent to CFZ in precinct R, with frontage to a   |  |

|   | collector road and accessible from the<br>primary shared path network, incorporating<br>not less than 0.5ha that is less than 2%<br>(finish grade) for active recreation,<br>consistent with desired planning outcome<br>(c).  |  |  |
|---|--|--|--|
| R19   | C19  |  |  |
| The land use plan submitted with an EDP is in | Precinct S   |  |  |
| accordance with figure 4.                     | Subject to the identification of precincts and key<br>roads in accordance with elements 2 and 3,<br>and to the zoning of land that is not in a future<br>urban area, the land use plan submitted with an<br>EDP shows in precinct S,   |  |  |
|   | <ul> <li>a) CFZ, to accommodate, at a minimum, an educational establishment (not less than 6ha) and other community uses (not less than 2ha), consistent with desired planning outcome (b)</li> </ul>  |  |  |
|   | b) PRZ1, over the balance.   |  |  |
| R20   | C20  |  |  |
| The land use plan submitted with an EDP is in | Precinct T   |  |  |
| accordance with figure 4.                     | Subject to the identification of precincts and key<br>roads in accordance with elements 2 and 3,<br>and to the zoning of land that is not in a future<br>urban area, the land use plan submitted with an<br>EDP shows in precinct T, RZ5, not less than<br>1.6ha, consistent with desired planning<br>outcome (b). |  |  |
| R21   | C21  |  |  |
| The land use plan submitted with an EDP is in | Precinct U   |  |  |
| accordance with figure 4.                     | Subject to the identification of precincts and key<br>roads in accordance with elements 2 and 3,<br>and to the zoning of land that is not in a future<br>urban area, the land use plan submitted with an<br>EDP shows in precinct U,   |  |  |
|   | a) CZ6, not less than 5.5ha, consistent with desired planning outcome (b)  |  |  |
|   | <ul> <li>b) PRZ1, with sufficient area and width to<br/>protect the associated water course,<br/>consistent with desired planning outcome<br/>(h).</li> </ul>  |  |  |

| R22   | C22   |  |  |
|---|---|--|--|
| The land use plan submitted with an EDP is in | Precinct V  |  |  |
| accordance with figure 4.                     | Subject to the identification of precincts and key roads in accordance with elements 2 and 3, and to the zoning of land that is not in a future urban area, the land use plan submitted with an EDP shows in precinct V,  |  |  |
|   | a) RZ1, consistent with desired planning outcome (a)  |  |  |
|   | <ul> <li>b) PRZ1, consistent with desired planning<br/>outcome (h).</li> </ul>  |  |  |
| R23   | C23   |  |  |
| The land use plan submitted with an EDP is in | Coombs urban open space corridor  |  |  |
| accordance with figure 4.                     | Subject to the identification of precincts and key<br>roads in accordance with elements 2 and 3,<br>and to the zoning of land that is not in a future<br>urban area, the land use plan submitted with an<br>EDP shows Coombs urban open space<br>corridor, PRZ1 and NUZ4, consistent with<br>desired planning outcome (h) that,   |  |  |
|   | <ul> <li>a) follows the unnamed water course from</li> <li>Wright to its confluence with Molonglo</li> <li>River</li> </ul>   |  |  |
|   | <ul> <li>b) includes a neighbourhood park, oval,<br/>cycleway and stormwater measures.</li> </ul>   |  |  |
| R24   | C24   |  |  |
| The land use plan submitted with an EDP is in | Weston Creek urban open space corridor  |  |  |
| accordance with figure 4.                     | Subject to the identification of precincts and key<br>roads in accordance with elements 2 and 3,<br>and to the zoning of land that is not in a future<br>urban area, the land use plan submitted with an<br>EDP shows Weston Creek urban open space<br>corridor, PRZ1, consistent with desired<br>planning outcome (h).           |  |  |
| R25   | C25   |  |  |
| The land use plan submitted with an EDP is in | Holdens Creek urban open space corridor   |  |  |
| accordance with figure 4.                     | Subject to the identification of precincts and key<br>roads in accordance with elements 2 and 3,<br>and to the zoning of land that is not in a future<br>urban area, the land use plan submitted with an<br>EDP shows Holdens Creek urban open space<br>corridor, PRZ1 and NUZ4, consistent with<br>desired planning outcome (h). |  |  |

| R26<br>The land use plan submitted with an EDP<br>includes PRZ1 to incorporate a buffer not less<br>than 20 metres wide (where measured wholly<br>outside the habitat areas) around areas of<br>moderate and high quality Pink-tailed worm lizard<br>(Aprasia parapulchella) habitat, as shown on<br>figure 5 and section viii. | This is a mandatory requirement. There is no applicable criterion.   |  |  |
|---|--|--|--|
| Element 2: Precincts  |  |  |  |
| Note: Desired planning outcomes relevant to this e  |  |  |  |
| Rules   | Criteria   |  |  |
| R27<br>The land use plan submitted with an EDP<br>complies with precincts shown on figure 2.  | C27<br>Subject to the zoning of land that is not in a<br>future urban area, the land use plan submitted<br>with an EDP identifies precincts with the<br>following characteristics:                     |  |  |
|   | <ul> <li>a) precinct A is bounded by Holdens Creek<br/>urban open space corridor, Molonglo River<br/>corridor, road 8 and precinct B</li> </ul>  |  |  |
|   | <ul> <li>b) precinct B is bounded by precinct C,<br/>Holdens Creek urban open space corridor,<br/>precinct A, road 3, precinct D and the<br/>north-south arterial road</li> </ul>                      |  |  |
|   | <ul> <li>c) precinct C is bounded by Holdens Creek<br/>urban open space corridor and precinct B,<br/>and may adjoin precinct A</li> </ul>  |  |  |
|   | <ul> <li>d) precinct D is part of the Coombs/Wright<br/>local centre. It is bounded by precinct B,<br/>road 7, precinct E and the north-south<br/>arterial road. It is transected by road 3</li> </ul> |  |  |
|   | <ul> <li>e) precinct E is bounded by precinct D,<br/>road 7, the urban open space corridor<br/>draining to Coombs pond and the north-<br/>south arterial road</li> </ul>                               |  |  |
|   | <ul> <li>f) precinct F is the Coombs community<br/>facilities precinct. It is bounded by road 3,<br/>road 8, Molonglo River corridor, Coombs<br/>urban open space corridor and road 7</li> </ul>       |  |  |
|   | <ul> <li>g) precinct G is bounded by the urban open<br/>space corridor draining to Coombs pond,<br/>road 7, road 4 and the north-south arterial<br/>road</li> </ul>                                    |  |  |
|   | <ul> <li>h) precinct H is bounded by Coombs urban<br/>open space corridor, Molonglo River</li> </ul>   |  |  |

|    | corridor, the urban open space surrounding<br>the proposed Weston Creek pond,<br>precinct I and road 7   |
|----|--|
| i) | precinct I is bounded by precinct H, Weston<br>Creek urban open space corridor and<br>road 7   |
| j) | precinct J is bounded by road 4, road 7,<br>Weston Creek urban open space corridor<br>and the north-south arterial road  |
| k) | precinct K is the site of the ACT Forestry<br>Depot. It is bounded by Weston Creek<br>urban open space corridor and the north-<br>south arterial road  |
| I) | precinct L is bounded by Molonglo River<br>corridor, Holdens Creek urban open space<br>corridor, precinct M and the existing water<br>supply easement  |
| m) | precinct M is bounded by the north western<br>boundary of Coombs, precinct L, Holdens<br>Creek urban open space corridor and the<br>north-south arterial road. It is transected<br>by the existing water supply easement |
| n) | precinct N is bounded by Holdens Creek<br>urban open space corridor, the north-south<br>arterial road, precinct O, precinct R and<br>Uriarra Road  |
| o) | precinct O is part of the Coombs/Wright<br>local centre. It is bounded by precinct N,<br>the north-south arterial road, precinct P and<br>road 6. It is transected by road 5   |
| p) | precinct P is bounded by precinct O, the<br>north-south arterial road, Coombs urban<br>open space overland flow corridor and<br>road 6   |
| q) | precinct Q is bounded by Coombs urban<br>open space overland flow corridor, the<br>north-south arterial road, Cotter Road and<br>road 6  |
| r) | precinct R is the balance of Wright south of<br>Holdens Creek. It is bounded by<br>precinct N, road 6, the north-south arterial<br>road, Cotter Road and Uriarra Road  |
| s) | precinct S is bounded by the northern<br>boundary of Wright, the north-south arterial<br>road, precinct T, the existing water supply   |

|               | Γ                          | and an all and the state of the second state o |
|---------------|----------------------------|--|
|               |                            | easement, precinct V and Uriarra Road  |
|               | t)                         | precinct T is bounded by the north-south<br>arterial road, the existing water supply<br>easement and precinct S  |
|               | u)                         | precinct U is bounded by the existing water<br>supply easement, the north-south arterial<br>road, Holdens Creek urban open space<br>corridor and Uriarra Road. It is transected<br>by road 1   |
|               | v)                         | precinct V is bounded by Uriarra Road, precinct S and precinct U   |
|               | w)                         | Coombs urban open space corridor,  |
|               |                            | <ul> <li>follows the unnamed water course from</li> <li>Wright to its confluence with Molonglo</li> <li>River</li> </ul>   |
|               |                            | ii. includes a neighbourhood park, oval, shared paths and stormwater measures  |
|               | x)                         | Weston Creek urban open space corridor<br>contains the proposed Weston Creek pond<br>and surrounding urban open space and<br>stormwater measures   |
|               | y)                         | Holdens Creek urban open space corridor<br>follows Holdens Creek from Uriarra Road<br>to its confluence with Molonglo River and<br>includes a pond, shared path and a section<br>of the Bicentennial National Trail.   |
| Element 3: Ic | dentification of key roads |  |

| Note:  | Desired planning outcomes relevant to this element are: ( | d), (f) and (n), |
|--------|---|------------------|
| 11010. | Booliou planning outcomot relovant to this clonient are.  |                  |

| Rules  | Criteria  |
|--|---|
| R28  |   |
| The land use plan submitted with an EDP complies with the location and configuration of the north-south arterial road, including lanes, underpasses, entry points, junctions and signals as shown on figure 3. | This is a mandatory requirement. There is no applicable criterion.  |
| R29  | C29   |
| The land use plan submitted with an EDP  | Road 1  |
| identifies key roads 1-8 in accordance with figure 3.  | Subject to the zoning of land that is not in a future urban area, and to previously approved EDPs, the land use plan submitted with an EDP shows and identifies road 1, that is the realignment of the eastern end of Uriarra Road to form a new junction at signalised intersection 3. |

| R30   | C30  |
|---|--|
| The land use plan submitted with an EDP identifies key roads 1-8 in accordance with figure 3. | Road 2   |
|   | Subject to the zoning of land that is not in a future urban area, and to previously approved EDPs, the land use plan submitted with an EDP shows and identifies road 2. Its key function is to provide convenient access to the northern part of Coombs (precincts L and M) from signalised intersection 3.  |
| R31   | C31  |
| The land use plan submitted with an EDP   | Road 3   |
| identifies key roads 1-8 in accordance with figure 3.   | Subject to the zoning of land that is not in a future urban area, and to previously approved EDPs, the land use plan submitted with an EDP shows and identifies road 3, the principal collector road to the Coombs low density residential area (precinct A) from signalised intersection 2.   |
| R32   | C32  |
| The land use plan submitted with an EDP   | Road 4   |
| identifies key roads 1-8 in accordance with figure 3.   | Subject to the zoning of land that is not in a<br>future urban area, and to previously approved<br>EDPs, the land use plan submitted with an EDP<br>shows and identifies road 4, which links<br>signalised intersection 1 with north Weston via<br>a proposed bridge and embankment at the<br>northern extremity of the proposed Weston<br>Creek pond. |
| R33   | C33  |
| The land use plan submitted with an EDP identifies key roads 1-8 in accordance with figure 3. | Road 5   |
|   | Subject to the zoning of land that is not in a future urban area, and to previously approved EDPs, the land use plan submitted with an EDP shows and identifies road 5, which links signalised intersection 2 to Uriarra Road.   |

| R34   | C34  |
|---|--|
| The land use plan submitted with an EDP               | Road 6   |
| identifies key roads 1-8 in accordance with figure 3. | Subject to the zoning of land that is not in a future urban area, and to previously approved EDPs, the land use plan submitted with an EDP shows and identifies road 6, which forms the boundary between the medium and high density residential and mixed use zones abutting the north south arterial and the lower density residential zones in Wright. Its key function is to provide a convenient link between abutting land uses and the signalised intersections on the north-south arterial road, and links road 5 and Cotter Road. |
| R35   | C35  |
| The land use plan submitted with an EDP               | Road 7   |
| identifies key roads 1-8 in accordance with figure 3. | Subject to the zoning of land that is not in a future urban area, and to previously approved EDPs, the land use plan submitted with an EDP shows and identifies road 7, which links roads 3 and 4, and forms the boundary between the medium and high density residential and mixed use zones abutting the north south arterial and the balance of Coombs. Its key function is to provide a convenient link between abutting land uses and the signalised intersections on the north-south arterial road.                                  |
| R36   | C36  |
| The land use plan submitted with an EDP               | Road 8   |
| identifies key roads 1-8 in accordance with figure 3. | Subject to the zoning of land that is not in a future urban area, and to previously approved EDPs, the land use plan submitted with an EDP shows and identifies road 8, which links road 3 with the edge road to Molonglo River corridor, and forms the boundary between Coombs CFZ (precinct F) and Coombs RZ1 (precinct A).  |

# Part B – Subdivision

#### Notes:

- 1. This part is applicable to the preparation and assessment of estate development plans (EDP). It should be read in conjunction with other relevant codes.
- 2. Precincts referred to in this part are as defined in Part A and shown on the relevant land use plan submitted for a development application where an EDP is required.
- 3. Sections referred to in this part are shown on figure 4, and they are located by cross sections lines.

#### Element 4: Block sizes

| Note: Desired planning outcomes relevant to this element are: (a) and (b).   |  |  |
|--|--|--|
| Rules  | Criteria   |  |
| R37  |  |  |
| RZ1 in each precinct,  | This is a mandatory requirement. There is no applicable criterion.   |  |
| <ul> <li>has a maximum of 50% of blocks less than<br/>500m<sup>2</sup>, and</li> </ul>   |  |  |
| <ul> <li>a maximum of 20% of blocks are less than 250m<sup>2</sup>.</li> </ul>   |  |  |
| Note: The 20% in b) is a subset of the 50% in<br>a). This rule applies to each precinct,<br>independently, i.e. without reference to proposed<br>subdivision of RZ1 in other precincts.  |  |  |
| Element 5: Multi-unit housing  |  |  |
| Note: Desired planning outcomes relevant to this element are: (a) and (b).   |  |  |
| Rules  | Criteria   |  |
| R38<br>In addition to the maximum number of dwellings<br>on multi-unit blocks, an EDP identifies the<br>minimum number of dwellings on multi-unit<br>blocks, in accordance with Part C.  | This is a mandatory requirement. There is no applicable criterion.   |  |
| Element 6: Open space  |  |  |
| Note: Desired planning outcomes relevant to this e   | element are: (a), (b), (c), (d), (e), (f), (g) and (p).  |  |
| Rules  | Criteria   |  |
| R39  | C39  |  |
| Edge streets are provided to not less than 75% of<br>the common boundary between blocks in urban<br>zones (other than single residential blocks) and<br>PRZ1 and NUZ4 in accordance with sections ii,<br>iii, iv, v, ix and x. | <ul> <li>Edge streets are provided to the common<br/>boundary between blocks in urban zones (other<br/>than single residential blocks and precinct C),<br/>and PRZ1 and NUZ4 to achieve the following:</li> <li>a) ease of access to urban open space<br/>corridors</li> </ul> |  |

|   | ,   |
|---|---|
|   | b) surveillance of urban open space corridors   |
|   | <ul> <li>avoidance of rear boundary fencing at the<br/>common boundary to PRZ1 and NUZ4</li> </ul>          |
|   | <ul> <li>d) ground floor dwelling address to urban<br/>open space where there is no edge street.</li> </ul> |
| R40   |   |
| There is no common boundary between a single residential block and PRZ1 or NUZ4. Edge streets are provided to the common boundary between single residential blocks and PRZ1 or NUZ4. | This is a mandatory requirement. There is no applicable criterion.  |
| R41   |   |
| Cotter Road edge treatment in Wright is in accordance with the following characteristics:   | This is a mandatory requirement. There is no applicable criterion.  |
| <ul> <li>a minimum 15 metre wide landscape buffer<br/>between Cotter Road and the service street</li> </ul>   |   |
| <ul> <li>b) no direct access to residential blocks<br/>permitted off Cotter Road.</li> </ul>  |   |
| R42   |   |
| Uriarra Road edge treatment in Wright in accordance with the following characteristics:   | This is a mandatory requirement. There is no applicable criterion.  |
| a) a minimum 15 metre wide landscape buffer between Uriarra Road  |   |
| <ul> <li>b) no direct access to residential blocks<br/>permitted off Uriarra Road.</li> </ul>   |   |
| R43   |   |
| Continuous edge roads are provided along the<br>boundary between urban development and<br>Molonglo River corridor and associated urban<br>open space.                                 | This is a mandatory requirement. There is no applicable criterion.  |
| R44   | C44   |
| Coombs urban open space overland flow corridor<br>is in accordance with figure 4 and the following<br>characteristics:  | Coombs urban open space overland flow corridor:   |
| a) is located adjacent to the school  | a) follows the unnamed water course from<br>Wright to its confluence with Molonglo                          |
| <ul> <li>b) includes a neighbourhood park, oval,<br/>cycleway and stormwater measures.</li> </ul>   | <ul><li>River</li><li>b) includes a neighbourhood park, oval, cycleway and stormwater measures.</li></ul>   |

#### Element 7: Shared paths

| Note: Desired planning outcomes relevant to this element are: (c), (d), (e), (f), (h), (l), (n), (o) and (q).  |   |
|--|---|
| Rules  | Criteria  |
| R45  | C45   |
| An off-road network of cycleways and pedestrian<br>paths to link key community and urban open<br>space destinations in the neighbourhood is<br>provided in accordance with figure 4. | An off-road network of cycleways and<br>pedestrian paths to link key community and<br>urban open space destinations in the<br>neighbourhood subject to element 1 is provided<br>including:  |
|  | a) a trunk cycleway following Molonglo River corridor   |
|  | <ul> <li>b) a trunk cycleway following road 8 from</li> <li>Molonglo River corridor trunk cycleway to</li> <li>the local centre adjoining precinct F</li> </ul>   |
|  | c) links to parks and neighbourhood facilities including shops and schools  |
|  | <ul> <li>an underpass under the north-south<br/>arterial road to provide access to Molonglo<br/>River corridor from:</li> </ul>   |
|  | i. the urban open space corridor north of the school in precinct S  |
|  | <ul> <li>Holdens Creek urban open space<br/>corridor, to provide trunk cycleway and<br/>equestrian access (for the<br/>Bicentennial National Trail) from<br/>Stromlo Forest Park through Holdens<br/>Creek urban open space corridor</li> </ul> |
|  | iii. Coombs urban open space corridor, to road 6 cycle path system network  |
|  | iv. Weston Creek urban open space corridor.   |
|  | e) a continuous primary pedestrian path<br>along both sides of the length of the north-<br>south arterial road of:  |
|  | i. a minimum 2 metres wide on the Coombs side of the road   |
|  | ii. a minimum 1.5 metres wide along the Wright side of the road.  |

| Ele | Element 8: Road network   |  |
|-----|---|--|
| No  | Note: Desired planning outcomes relevant to this element are: b, c, d, e, f, g, i, l, n, o and q.                                     |  |
| Ru  | les   | Criteria   |
| R4  | 6   | C46  |
|     | nctions with the north south arterial are limited he following:   | Intersections on the north-south arterial road will<br>be located and configured to achieve all of the |
| a)  | locations shown in Figure 3   | following:   |
| b)  | an uncontrolled T-intersection adjacent to the Stromlo Forestry Depot (temporary only)  | <ul><li>a) convenient and safe vehicular access</li><li>b) pedestrian and cyclist safety</li></ul>     |
| c)  | a left-in/left out arrangement near the<br>Holdens Creek bridge accessing to the east   | c) minimal impact on through traffic flow.   |
| d)  | protected right turn arrangements at the following locations –  |  |
|     | <ul> <li>adjacent to the Stromlo Forest Depot [in<br/>place of temporary arrangements<br/>referred to in item b)]</li> </ul>          |  |
|     | <li>ii. approximately 100m to the west of the<br/>junction referred to in item d)i)</li>  |  |
|     | <ul> <li>iii. approximately mid way between</li> <li>intersections 1 and 2 shown on Figure 3</li> <li>accessing both sides</li> </ul> |  |
|     | iv. at Holdens Creek accessing Uriarra<br>Road  |  |
| e)  | a left-in/left out arrangement at the location referred to in item d) ii).  |  |
| R4  | 6A  | C46A   |
|     | nicular access to Wright complies with both of following:   | This is a mandatory requirement. There is no applicable criterion.                                     |
| a)  | not fewer than 1 access from Uriarra Road   |  |
| b)  | not fewer than 1 access from Cotter Road.   |  |
| R4  | 6B  | C46B   |
| adj | nicular access from the north south arterial to oining blocks is permitted only from service bets.                                    | This is a mandatory requirement. There is no applicable criterion.                                     |
|     | s rule does not apply to the Stromlo Forestry pot.  |  |

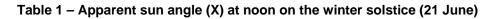
| Element 9: Stormwater  |  |
|--|--|
| Note: Desired planning outcomes relevant to this element are: (g), (h), (k), (l), (m) and (p).   |  |
| Rules  | Criteria   |
| R47  | C47  |
| Stormwater treatment ponds and overland flow paths are provided as indicated on figure 4 and   | Stormwater treatment measures are provided for the purpose of stormwater management to:  |
| sections i, ii, iii, iv, v, vii, ix, x, xi and xii for the   | a) form a key visual and recreational feature  |
| purpose of stormwater management.  | <ul> <li>b) provide landscaping to enhance local<br/>ecological features and provide recreational<br/>amenity such as public parkland with<br/>waterside promenades, picnic areas and<br/>playgrounds</li> </ul> |
|  | c) provide public access   |
|  | <ul> <li>create linear park systems with<br/>pedestrian/cycle links.</li> </ul>  |
| R48  |  |
| Molonglo surge protection line is provided in<br>Coombs as indicated on figure 4. No leases<br>(other than holding leases) are to be issued<br>down-slope of this line until it is demonstrated<br>that Scrivener Dam meets flood safety and<br>operational requirements, based on the<br>applicable Australian National Committee on<br>Large Dams (ANCOLD) guidelines. | This is a mandatory requirement. There is no applicable criterion.   |

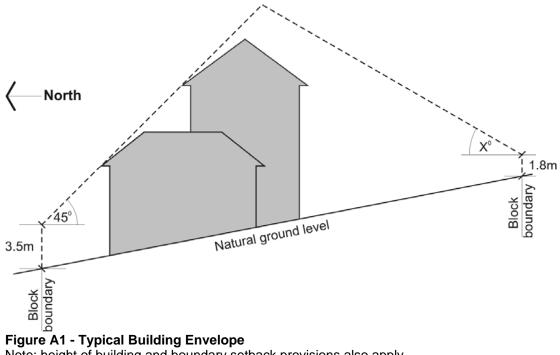
| Pa                 | rt C – Buildings and structu   | ires   |  |
|--------------------|--|--|--|
| Not                | <b>Note:</b> Sections referred to in this part are shown on figure 4, and they are located by cross sections lines.  |  |  |
| Not                | <b>Note:</b> Building heights referred to in this part exclude minor structures such as garbage enclosures, fences and the like.   |  |  |
| Elei               | Element 10: Residential density  |  |  |
| Not                | e: Desired planning outcomes relevant to this e  | element are: (a), (b), (c) and (e).                                |  |
| Rul                | es   | Criteria   |  |
| R49                |  |  |  |
| N, I<br>der<br>dwe | RZ4 and RZ5 zones in precincts B, E, G, I, M,<br>P, Q and T, the minimum average residential<br>usity for these zones in each precinct is one<br>elling for each $200m^2$ of site area (rounded to<br>nearest whole number). | This is a mandatory requirement. There is no applicable criterion. |  |
| R50                |  |  |  |
| min<br>dwe         | CZ4 and CZ5 in precincts D, J, K and O, the imum residential density on each block is one elling for each $150m^2$ of site area (rounded to nearest whole number).   | This is a mandatory requirement. There is no applicable criterion. |  |
| R51                |  |  |  |
|                    | RZ1, the maximum <i>net residential density</i> is dwellings/hectare.  | This is a mandatory requirement. There is no applicable criterion. |  |
| Elei               | Element 11: Residential buildings – RZ5  |  |  |
| Not                | Note: Desired planning outcomes relevant to this element are: (a), (b), (c), (g) and (i).  |  |  |
| Rules Criteria     |  | Criteria   |  |
| R52                | 2  |  |  |
| buil               | ldings in RZ5 (section vi) have minimum<br>ding height of 2 storeys, with a minimum of<br>oreys fronting the north-south arterial road.  | This is a mandatory requirement. There is no applicable criterion. |  |
| Elei               | nent 12: Local centre/mixed use node – C   | Z5/CZ4   |  |
| Not                | e: Desired planning outcomes relevant to this e  | element are: (b) and (o).  |  |
| Rul                | es   | Criteria   |  |
| R53                |  |  |  |
| Bui                | ldings in CZ5  | This is a mandatory requirement. There is no                       |  |
| a)                 | at the junction of the north-south arterial<br>road and the east-west collector road<br>address both the north-south arterial road<br>and the east-west collector road   | applicable criterion.  |  |
| b)                 | facing John Gorton Drive have a minimum building height of 3 storeys.  |  |  |

|   | C54   |  |
|---|---|--|
| There is no applicable rule.  | Buildings in CZ5 at the junction of the north-<br>south arterial road and east-west collector road,<br>and fronting the collector road, are designed to<br>be adaptable for commercial use. |  |
| R55   |   |  |
| Buildings in CZ5 in precinct C on figure 2 and section xi have a maximum building height of 3 storeys.  | This is a mandatory requirement. There is no applicable criterion.  |  |
| R56   |   |  |
| Buildings in CZ4 have the following characteristics:  | This is a mandatory requirement. There is no applicable criterion.  |  |
| a) minimum building height of 3 storeys   |   |  |
| <ul> <li>an external pedestrian plaza fronting the<br/>east-west collector road.</li> </ul>   |   |  |
|   | C57   |  |
| There is no applicable rule.  | Buildings in CZ4 are designed to have the ground floor level be adaptable for commercial use.   |  |
| Element 13: Community facilities  |   |  |
| Note: Desired planning outcomes relevant  | to this element are: (b) and (o).   |  |
| Rules   | Criteria  |  |
| R58   |   |  |
| Buildings in CFZ specified in R6) and C6) in precinct F on figure 2 and figure 4 must provide for community use.  | This is a mandatory requirement. There is no applicable criterion.  |  |
| Element 14: Access to and from Uriarra Road   |   |  |
| Element 14: Access to and from Uriarra Road   |   |  |
| Element 14: Access to and from Uriarra Road<br>Note: Desired planning outcomes relevant   | to this element are: (c), (d) and (n).  |  |
|   | to this element are: (c), (d) and (n).<br>Criteria  |  |
| Note: Desired planning outcomes relevant  |   |  |
| Note: Desired planning outcomes relevant Rules  |   |  |
| Note: Desired planning outcomes relevant<br>Rules<br>R59<br>No direct vehicular access is permitted to or from  | Criteria<br>This is a mandatory requirement. There is no  |  |
| Note: Desired planning outcomes relevant<br>Rules<br>R59<br>No direct vehicular access is permitted to or from<br>residential blocks abutting Uriarra Road.   | Criteria<br>This is a mandatory requirement. There is no<br>applicable criterion.   |  |
| Note: Desired planning outcomes relevant<br>Rules<br>R59<br>No direct vehicular access is permitted to or from<br>residential blocks abutting Uriarra Road.<br>Element 15: Multi-unit sites   | Criteria<br>This is a mandatory requirement. There is no<br>applicable criterion.   |  |
| Note: Desired planning outcomes relevant<br>Rules<br>R59<br>No direct vehicular access is permitted to or from<br>residential blocks abutting Uriarra Road.<br>Element 15: Multi-unit sites<br>Note: Desired planning outcomes relevant | Criteria<br>This is a mandatory requirement. There is no<br>applicable criterion.<br>to this element are: (b), (c), (e), (f) and (h).   |  |
| Note: Desired planning outcomes relevant<br>Rules<br>R59<br>No direct vehicular access is permitted to or from<br>residential blocks abutting Uriarra Road.<br>Element 15: Multi-unit sites<br>Note: Desired planning outcomes relevant | Criteria<br>This is a mandatory requirement. There is no<br>applicable criterion.<br>to this element are: (b), (c), (e), (f) and (h).<br>Criteria   |  |

|   | corridors  |
|---|--|
|   | b) surveillance of urban open space corridors  |
|   | c) avoidance of rear boundary fencing  |
|   | d) ground floor dwelling address to urban  |
|   | open space where there is no edge street.  |
| Element 16: Building envelopes – all zones  |  |
| Note: Desired planning outcomes relevant to th  | is element are: (a) and (g).   |
| Rules   | Criteria   |
| 16.1 Building envelope – Residential buildings v  | with three storeys or fewer  |
|   |  |
| R62   | C62  |
| This rule applies to single dwelling housing or   | Buildings achieve all of the following:  |
| multi unit housing with three storeys or fewer.   | a) consistency with the <i>desired character</i>   |
| Buildings are sited wholly within the building<br>envelope formed by projecting planes over the<br>subject <i>block</i> comprising lines projected at 45° to<br>the horizontal from an infinite number of points on<br>a line of infinite length 3.5m above each side and<br>rear boundary, except for <i>northern boundaries</i> of<br>adjoining <i>residential blocks</i> , which are dealt with<br>by the next rule. | b) reasonable levels of privacy for <i>dwellings</i><br>on adjoining <i>residential blocks</i> and their<br>associated <i>private open space</i> . |
| Refer Figure A1.  |  |
| R63   |  |
| Buildings are sited wholly within the building<br>envelope formed by projecting planes over the<br>subject <i>block</i> comprising lines projected X° to the<br>horizontal from an infinite number of points on a<br>line of infinite length 1.8m above the <i>northern</i><br><i>boundary</i> or boundaries of an adjoining<br><i>residential block</i> .  | This is a mandatory requirement. There is no applicable criterion  |
| X° is the apparent sun angle at noon on the winter solstice. For the purposes of this rule values for X are given in Table 1.   |  |
| Refer Figure A1.  |  |
| This rule does not apply to that part of the <i>building</i> on a <i>single dwelling block</i> in an <i>integrated housing development parcel</i> proposed to be built to a boundary of the <i>block</i> .  |  |

| Aspect of northern boundary<br>or north facing window<br>(bearing of line drawn perpendicular to the<br>boundary or window) | Angle<br>(X) |
|---|--------------|
| North 0-9° East   | 32 °         |
| North 0-9° West   |              |
| North 10-19 <sup>°</sup> East   | 35 °         |
| North 10-19° West   |              |
| North 20-29° East   | 37 °         |
| North 20-29° West   |              |
| North 30-39° East   | 39°          |
| North 30-39° West   |              |
| North 40-50° East   | 41 °         |
| North 40-50° West   |              |





Note: height of building and boundary setback provisions also apply

| Part D – Environment  |  |
|---|--|
| Element 17: Matters of national environmental significance  |  |
| Rules   | Criteria   |
| R64   |  |
| This rule applies to the area shown in Figure 6.  | This is a mandatory rule. There is no criterion. |
| Development is not inconsistent with the<br>Molonglo Valley Plan for the Protection of<br>Matters of National Environmental Significance<br>(NES Plan). |  |

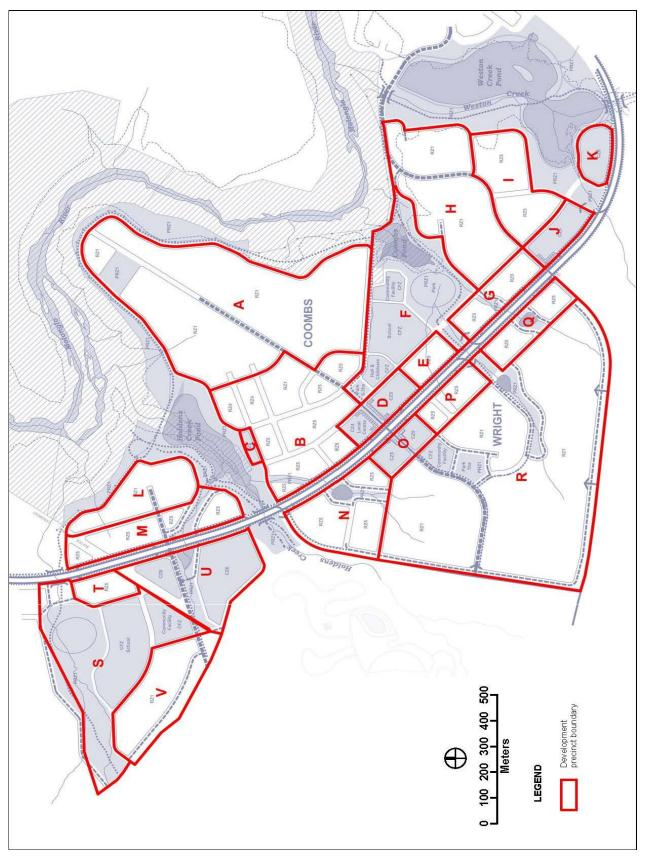


Figure 2: Development precincts

15.11 Coombs and Wright Concept Plan Effective: 15 January 2014

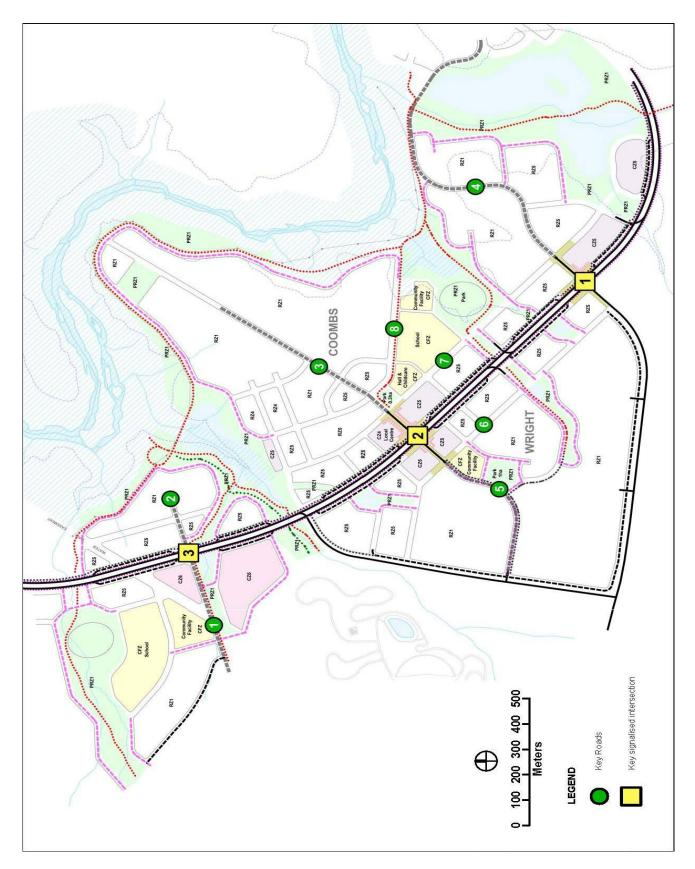


Figure 3: Key roads and signalised intersections

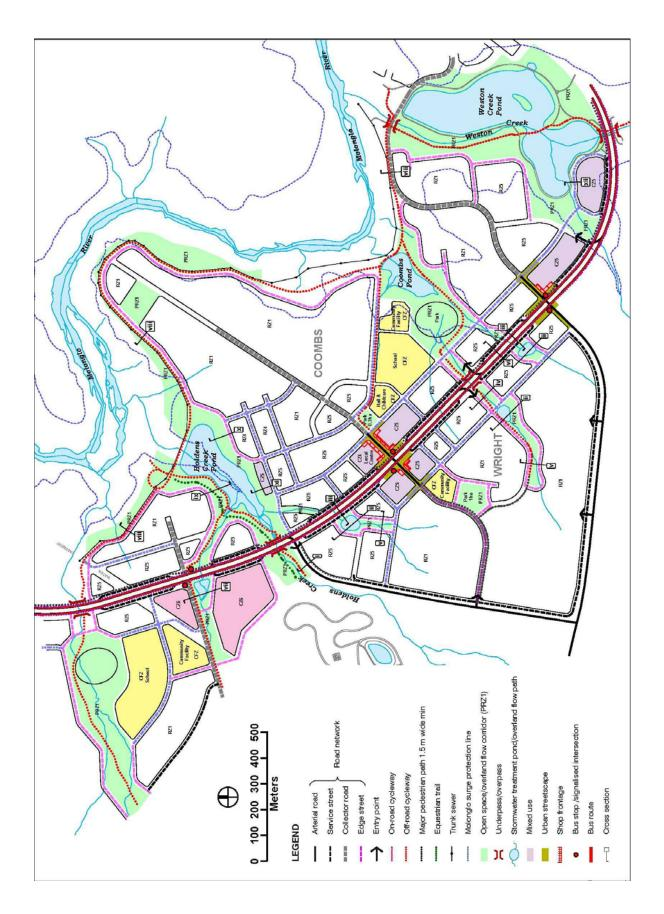


Figure 4: Concept plan

15.11 Coombs and Wright Concept Plan Effective: 15 January 2014

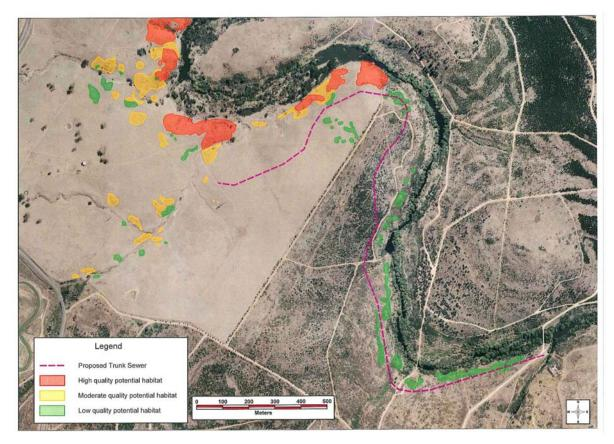


Figure 5: Areas of Pink-tailed worm lizard (Aprasia parapulchella) habitat

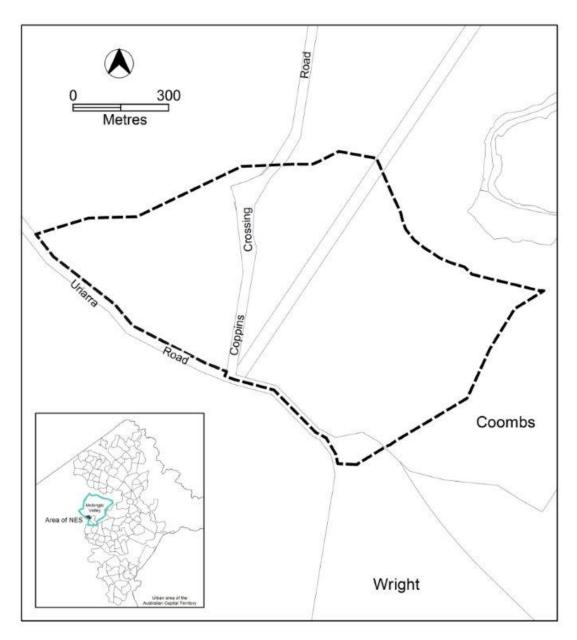
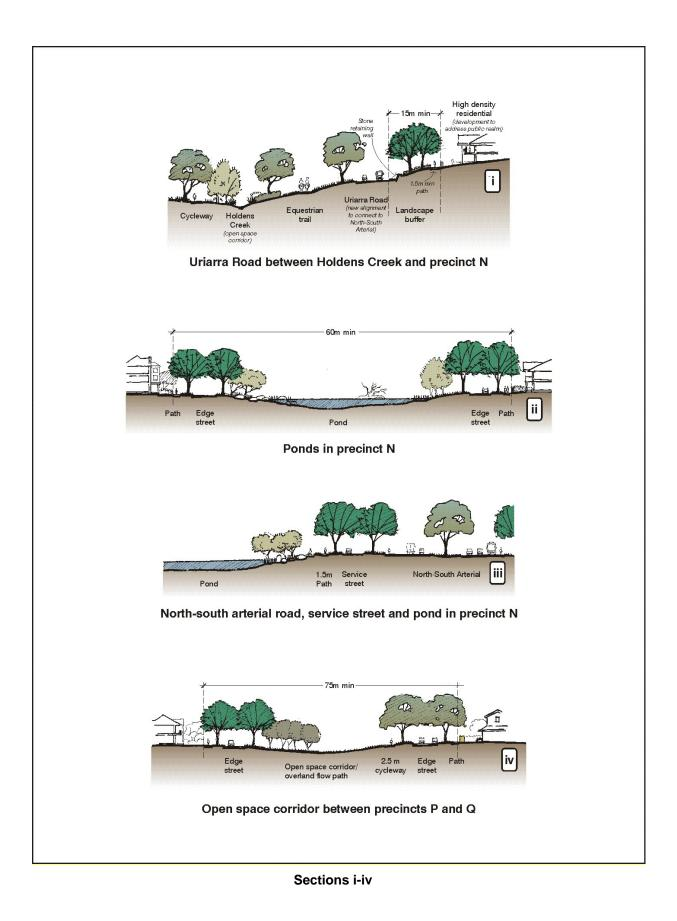
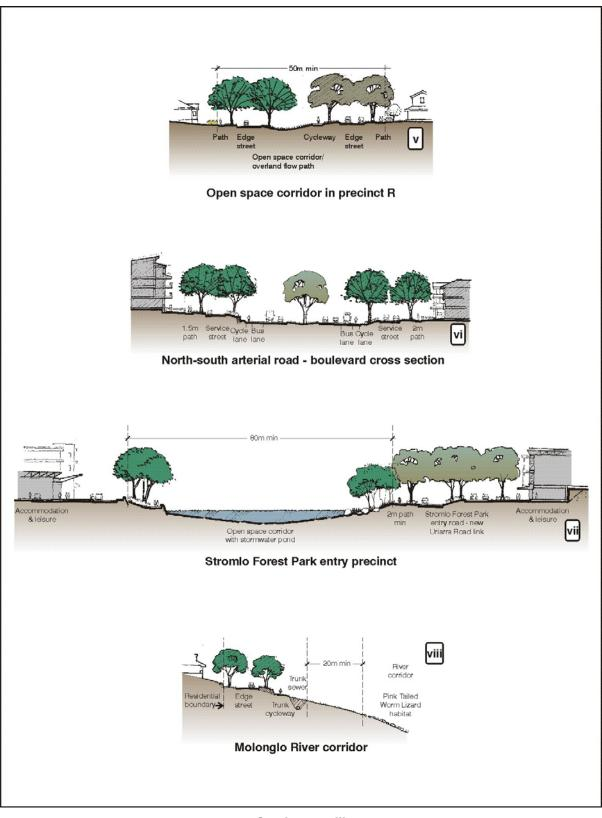
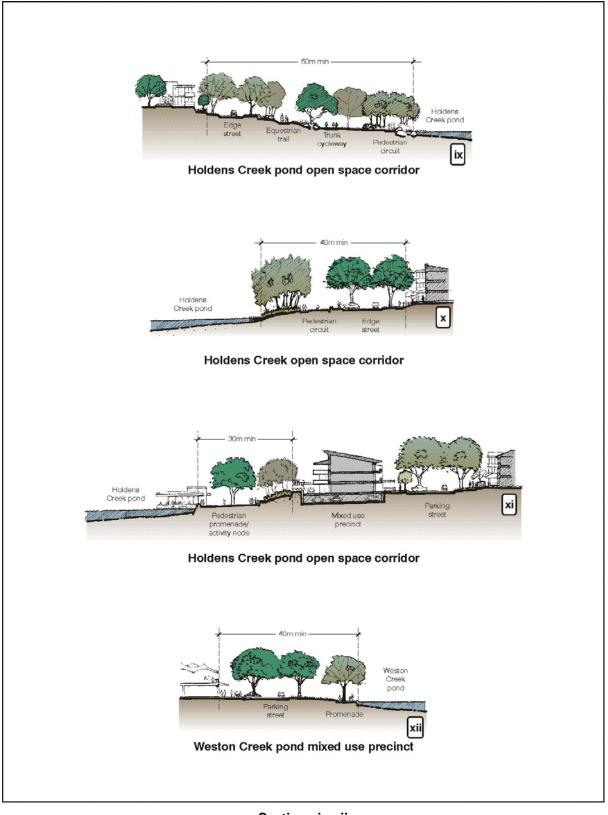


Figure 6: Area affected by the NES Plan





#### Sections v-viii



Sections ix-xii