#### Australian Capital Territory

# Public Roads (Stromlo) Declaration 2014 (No 1)

#### R25/14

**Notifiable Instrument NI2014-516** 

made under the

Public Roads Act 1902, section 18 (Lands reserved as roads may be declared public roads)

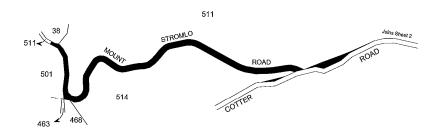
I declare that the land described below shall be public roads.

Bill Hirst Surveyor-General of the ACT Delegate of the Minister

Date: 17 October 2014

The land adjacent to Blocks 38, 59, 468, 489, 501, 511, 513 and 514 in the District of Stromlo, shown in thick black lines on the plan annexed hereto.





#### ROAD OPENING

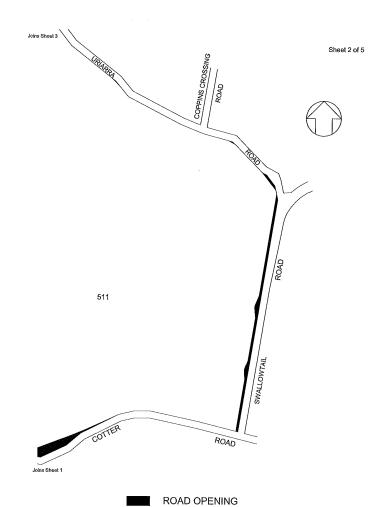
### DISTRICT OF STROMLO

This is Sheet 1 of the plan annexed to Public Roads (Stromlo) Declaration 2014 (No 1)

signed on this

day of October

2014.

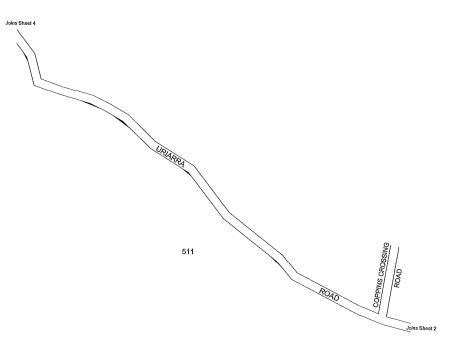


# DISTRICT OF STROMLO

This is Sheet 2 of the plan annexed to Public Roads (Stromlo) Declaration 2014 (No 1) signed on this  $17^{\text{T-H}}$  day of 2014.

Sheet 3 of 5





#### ROAD OPENING

## DISTRICT OF STROMLO

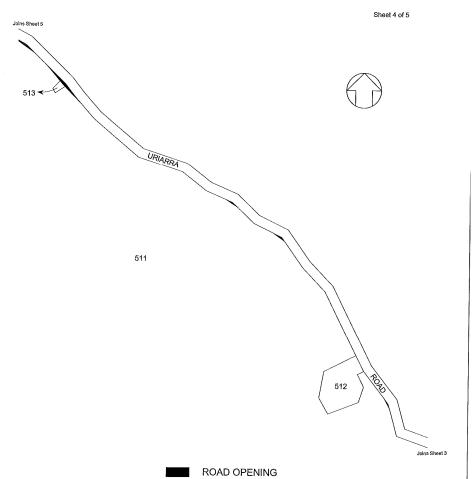
This is Sheet 3 of the plan annexed to Public Roads (Stromlo) Declaration 2014 (No 1)

signed on this

1774

day of October

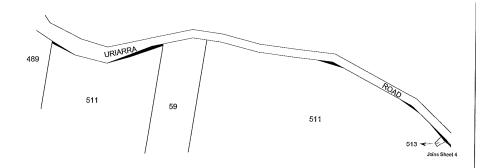
2014.



# DISRICT OF STROMLO

Sheet 5 of 5





#### ROAD OPENING

#### DISTRICT OF STROMLO

This is Sheet 5 of the plan annexed to Public Roads (Stromlo) Declaration 2014 (No 1)

signed on this

17714

day of October

2014.