Australian Capital Territory

# Nature Conservation (Closed Reserves) Declaration 2020 (No 6)

#### Notifiable instrument NI2020–50

made under the

Nature Conservation Act 2014, s 259 (Conservator may close reserve)

### 1 Name of instrument

This instrument is the *Nature Conservation (Closed Reserves) Declaration* 2020 (No 6).

#### 2 Commencement

This instrument commences on 28 January 2020.

#### 3 Declaration

I declare public access to the reserves specified in column 2 of schedule 1 is prohibited.

### 4 Expiry

This instrument expires on 31 January 2020.

Ian Walker Conservator of Flora and Fauna 24 January 2020

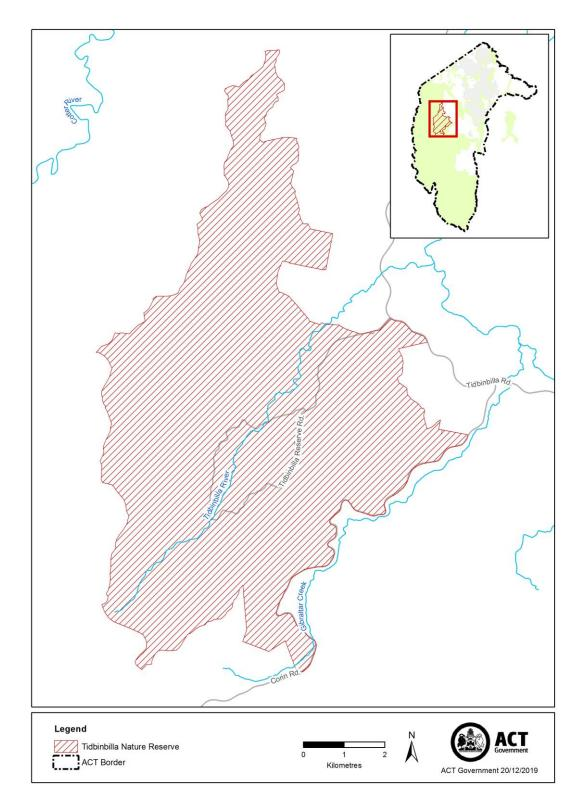
# Schedule 1 Closed reserves

(see s 3)

column 1	column 2
item	reserve
1	The area identified in schedule 2 known as Tidbinbilla Nature Reserve
2	The area identified in schedule 3 known as Lower Molonglo River Corridor
3	The area identified in schedule 4 known as Molonglo Gorge Nature Reserve
4	The area identified in schedule 5 known as Namadgi National Park
5	The area identified in schedule 6 known as Lower Cotter Catchment
6	The area identified in schedule 7 known as Bullen Range Nature Reserve, west of the Murrumbidgee River
7	The area identified in schedule 8 known as Stony Creek Nature Reserve, west of the Murrumbidgee River
8	The area identified in schedule 9 known as Sherwood Forest Special Purpose Reserve

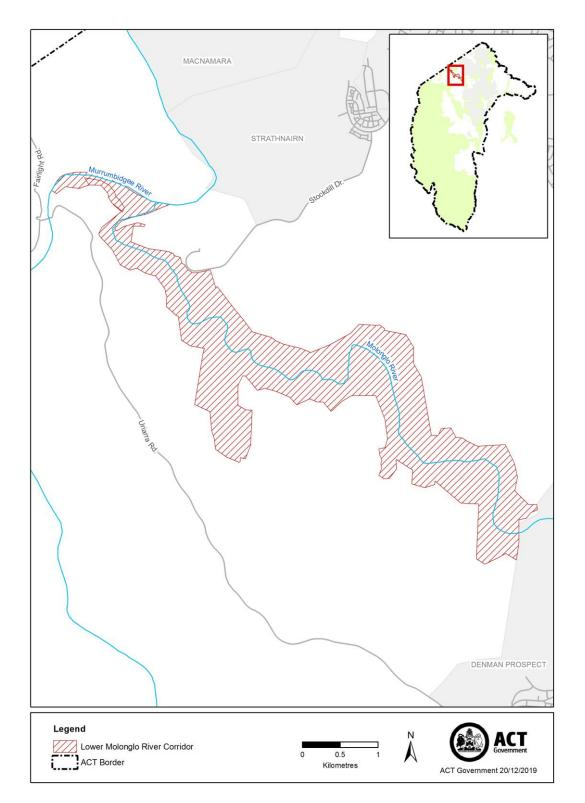
**Tidbinbilla Nature Reserve** 

(see sch 1 item 1)



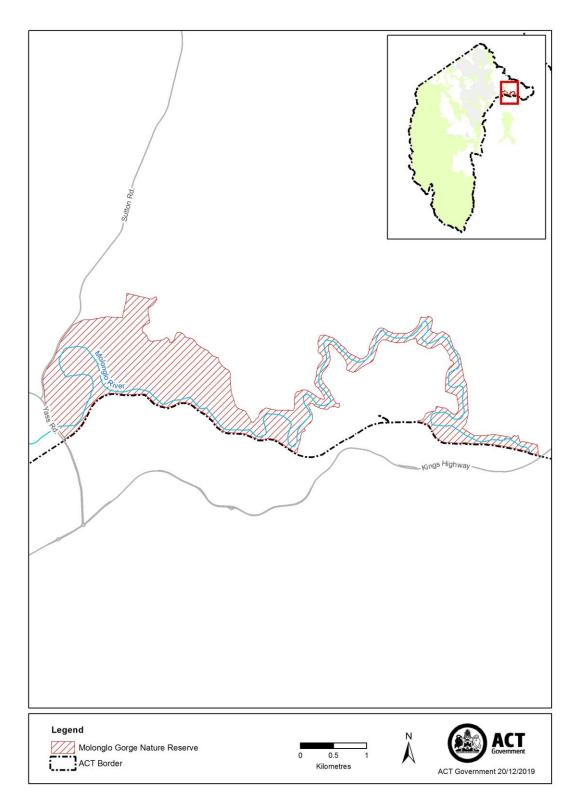
Lower Molonglo River Corridor

(see sch 1 item 2)



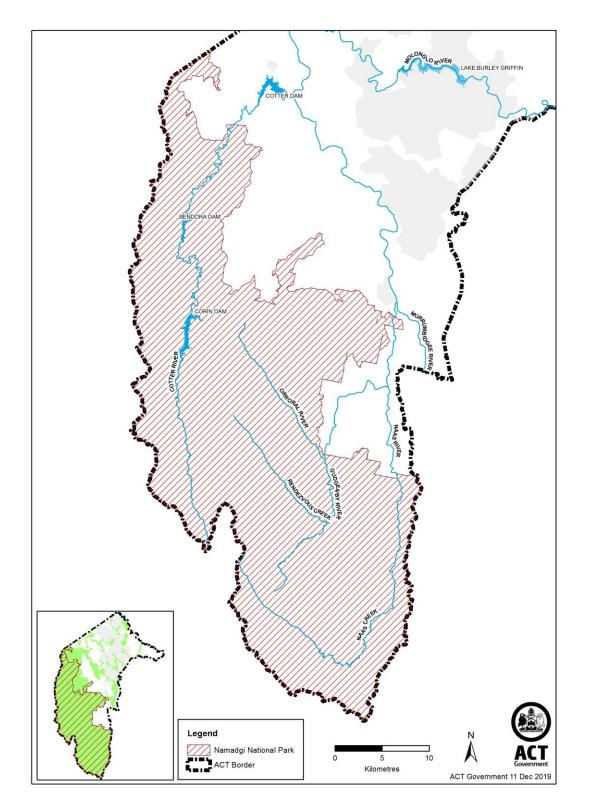
# Molonglo Gorge Nature Reserve

(see sch 1 item 3)



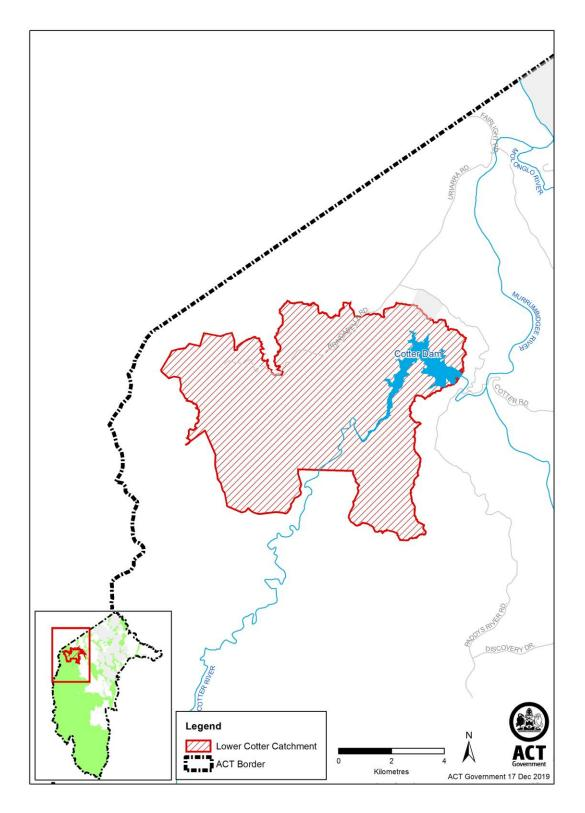
Namadgi National Park

(see sch 1 item 4)



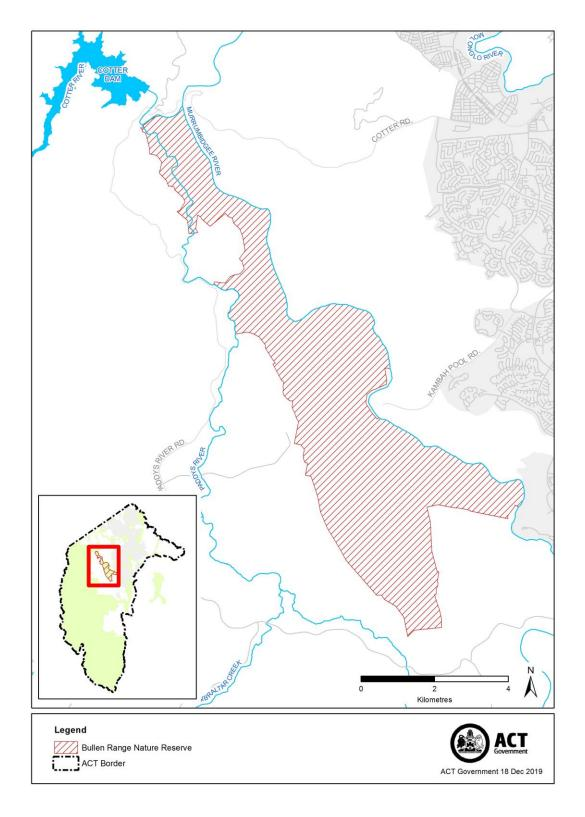
**Lower Cotter Catchment** 

(see sch 1 item 5)



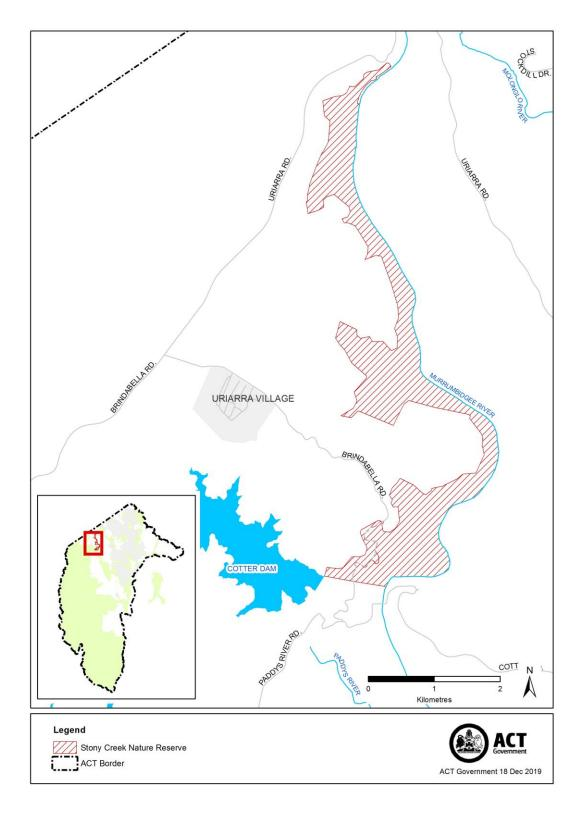
# Bullen Range Nature Reserve, west of the Murrumbidgee River

(see sch 1 item 8)



# Stony Creek Nature Reserve, west of the Murrumbidgee River

(see sch 1 item 9)



# **Sherwood Forest Special Purpose Reserve**

(see sch 1 item 8)

